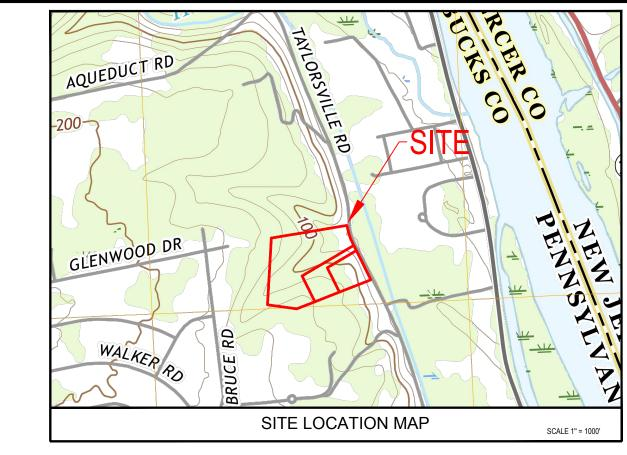


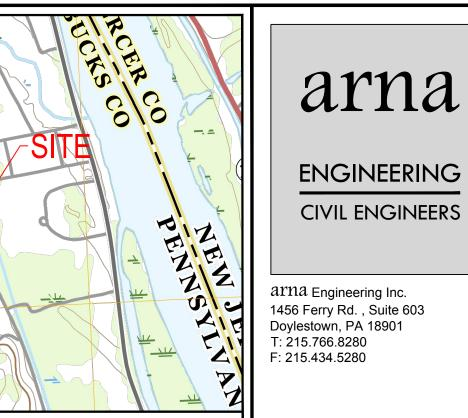
ZONING DISTRICT: CR-1-COUNTRY RESIDENTIAL/LOW DENSITY DISTRICTS REQUIRED/PERMITTED PROPOSED LOT 1 PROPOSED LOT 2 B-1-Single-Family B-1-Single-Family B-1-Single-Family **Detached Dwelling** Detached Dwelling Detached Dwelling 1 AC 8.037 AC 6.392 AC Minimum Lot Width at Building Setback Line 150 FT 380 FT 264 FT 35 FT < 35 FT < 35 FT 0.18 < 0.18 < 0.18 60 FT >60 FT 40 FT >40 FT >40 FT 50 FT > 50 FT > 50 FT 2 spaces 2 spaces 2 spaces

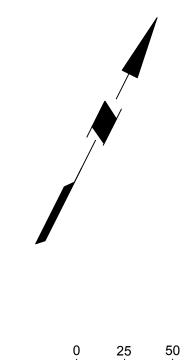


- 1. THIS PLAN IS NOT VALID UNLESS EMBOSSED WITH THE SEAL OF THE UNDERSIGNED PROFESSIONAL(S).
- 2. EXISTING FEATURES AND BOUNDARY INFORMATION SHOWN ON THIS PLAN ARE BASED ON SURVEY PROVIDED IN CAD FORMAT PREPARED BY CAVANAUGH'S SURVEYING SERVICES, DATED
- 3. THE PROJECT SITE CONSISTS OF:

AREA = 10.245 AC (GROSS) AREA = 2.528 AC (GROSS) T.M.P. # 47-020-104 T.M.P. # 47-020-038 T.M.P. # 47-020-038-1001 AREA = 2.474 AC (GROSS)

- APPLICANT IS PROPOSING TO CONSOLIDATE T.M.P. # 47-020-038 AND 47-020-038-001, AS WELL AS ADJUSTMENT OF LOT LINE FOR T.M.P # 47-020-104.
 - AREA = 8.307 AC(GROSS), 8.037 AC (BASE) AREA = 6.940 AC(GROSS), 6.392 AC (BASE)
- 5. THE SUBJECT SITE IS LOCATED IN THE CR-1: COUNTRY RESIDENTIAL/ LOW DENSITY ZONING DISTRICT OF UPPER MAKEFIELD TOWNSHIP.
- 6. THE SITE IS OUTSIDE OF THE 100-YR FLOODPLAIN BASED ON THE MAP ENTITLED "NATIONAL FLOOD INSURANCE PROGRAM, FIRM, FLOOD INSURANCE RATE MAP, BUCKS COUNTY, PENNSYLVANIA, MAP NUMBER 42017C 363 J, REVISED: MARCH 16,
- 7. ULTIMATE RIGHT-OF-WAY WIDTH FOR ROADWAYS IS BASED ON "HIGHWAY CLASSIFICATION MAP" FOR NEWTOWN, UPPER MAKEFIELD, AND WRIGHTSTOWN TOWNSHIPS, DATED 2001.





SCALE IN FEET


TAYLORSVILLE

ROAD RESIDENTIAL

TMP # 47-020-104, TMP# 47-020-038, & TMP # 47-020-038-001

UPPER MAKEFILED TOWNSHIP BUCKS COUNTY PENNSYLVANIA

Drawing Title LOT CONSOLIDATION/ LOT LINE ADJUSTMENT (RECORD) PLAN



APPLICANT/OWNER:

√_S02°00'20"E 66.64'

—N27°33'36"W 60.67'

FRONT YARD

SETBACK

60.0' | →FRONT YARD →

EXISTING LOT LINE TO BE EXTINGUISHED

T.P.N. 47-020-038-00

107760.14 S.F. 2.474 ACRES

Upper Makefield Land Holdings, LLC. Zaveta Custom Homes 4030 Skyron Drive, Suite H Doylestown, PA 18902 Phone: 215.348.0882

LEGEND			DATE	
EXISTING SYMBOLS & LINES	PROPOSED SYMBOLS & LINES		RI	
STORM DRAIN GAS LINE ELECTRIC LINE		SITE — SETBACK LINE — ROAD CENTER LINE	Project	No.
OVERHEAD WIRE	▼	BUILDING DOOR	Date	
TREE LINE		EDGE OF PAVEMENT TRAFFIC SIGN PROPOSED LOT LINE	Scale	
○- HYDRANT	0	CONCRETE MONUMENT	Drawn	Ву
Ø ⑤ Ē ๋ @ MANHOLE (TYPE AS LABELED) GAS VALVE			Checke	ed By
UNKNOWN VALVE CATCH BASIN SPOT ELEVATION			Drawin	ıg No.
− − −180 − − − EXISTING CONTOUR © CLEAN OUT TREE				S- 1
SIGN EXISTING MONUMENT				

COMMENTS REVISIONS

23001430 07-23-2021 1" = 50 hecked By

CS-100